From: Mark Rose

To: Cnty 2025 Comp-Plan; Bart Catching; Jose Alvarez; Sue Marshall; Karen Bowerman; Michelle Belkot; Glen Yung;

Gary Medvigy

Subject: Opposition to Mining Overlay on Deer Drive Date: Thursday, October 10, 2024 10:05:47 AM

Attachments: <u>image.png</u>

image.png

Running out of gravel.png

Fox.png

BRP 2025 Comprehensive Growth Management Plan Update Clark County Community 35836797.pdf

EXTERNAL: This email originated from outside of Clark County. Do not click links or open attachments unless you recognize the sender and know the content is safe.

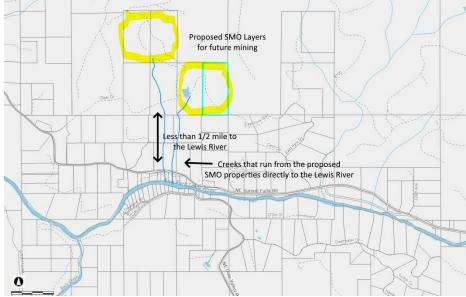
Mr. Catching, Mr. Alvarez, Honorable Councilors, and the planning commission,

Please submit this email for public comment and add it to the 2025 Comp Plan Index of Record **in opposition** to the proposed mining overlay (SMO) on Deer Drive off of Sunset Falls Road for parcel numbers 247859000, 247858000, 247860000, and 247849000.

I have spent the last 10+ years opposing the SMO expansion and lack of county oversight to the operations of the Yacolt Mountain Quarry. Fed up with the lack of action, approved expansion, and continued abuses by the operator, I moved away from Kelly Road.

Imagine my frustration to learn that a new Surface Mine Overlay (SMO) designation has been requested for 80 acres less than 4/10 of a mile directly above my home (parcel numbers 247859000, 247858000, 247860000, 247849000). And even worse, less than half a mile above the Lewis River.

There is no way in hell that a mine of any kind should be within half a mile of a federally protected and state-protected river. Both governments have spent tens of millions of dollars protecting this sacred watershed and the salmon within it.



A mine in this vicinity will cause irreversible damage to this protected watershed. There are two seasonal creeks that run from the proposed SMO properties down in between our homes and feed directly into the Lewis River. The county has been tough in enforcing that these streams cannot be touched by the homeowners so why would you allow a mine from which these creeks originate to operate near them?

Do not allow the SMO designation. Once an SMO is approved it is downhill from there. The mineral rights owners will run roughshod over the county and local neighbors. The lack of county resources will play out like it has near Yacolt Mountain and negatively impact the lives and property values in the community. The addition of potentially hundreds of dump trucks and transfer trucks will cause traffic nightmares on our narrow neighborhood roads. The noise pollution from blasting and rock crushing will lower the quality of lives for those of us who live on Sunset Falls and Dole Valley. The echo of the blasts and rock crushing in would be unimaginable in this valley.

The request to change the zoning to an SMO designation by the mineral rights owner unbeknownst to the surface property owner feels to me like a form of **predatory behavior**. There is no way that the surface property owner's needs can co-exist with the mineral rights owner if they want to run a mine - unless they are in it together. As I understand it, the surface property rights owner was unaware of this request for SMO designation and opposes such an action.

The county should investigate all requests by BRP, LLC. They own 1500 acres of mineral and surface rights in Clark County and are requesting over 20 of their properties be designated SMO. Every single surface rights owner associated with these properties should be notified directly and given the opportunity to respond.


The county should also be concerned about the harm that BRP, LLC a company from West Virginia with no vested interest other than profiteering from the State of WA or Clark County will cause to the local community. **Their predatory behavior seeking SMO designation on properties in which they don't own the surface rights, especially on parcel numbers 247859000, 247858000, 247860000, and 247849000 should be stopped.**

Please do the right thing by the people of Clark County, our community, and our neighbors and oppose and vote no on the SMO designation of parcel numbers 247859000, 247858000, 247860000, and 247849000.


And because a picture is worth a thousand words and if the written word is not enough to persuade you, I leave you with these memes...













--

Mark T. Rose 30505 NE Olson Rd, Yacolt, WA 98675 971-227-5591 mark.t.rose@gmail.com From: Sonja Wiser

To: <u>Clark, Adam; Cnty 2025 Comp Plan; Bart Catching</u>

Cc: Jose Alvarez; Oliver Orjiako

Subject: RE: BRP LLC - Comprehensive Plan Update 2025

Date: Monday, March 4, 2024 10:14:35 AM

Attachments: BRP LLC Letter Re Comp Plan Update 2025 Clark County, WA.pdf

Dear Adam: Thank you for your comments related to the 2025 Comp Plan Re: the parcels on the attached table. Your comments have been forwarded to staff and will be added to the 2025 Comp Plan Index of Record. Your name and email have been added to our database to receive future communications related to the 2025 Comp Plan. Please let us know if you have further questions. Thank you.

https://clark.wa.gov/community-planning/2025-update-public-comment

From: Clark, Adam <aclark@wpplp.com> Sent: Friday, March 1, 2024 10:45 AM

To: Cnty 2025 Comp Plan comp.plan@clark.wa.gov **Subject:** BRP LLC - Comprehensive Plan Update 2025

EXTERNAL: This email originated from outside of Clark County. Do not click links or open attachments unless you recognize the sender and know the content is safe.

Good Afternoon,

Please see the attached letter regarding the Comprehensive Plan Update 2025. If you have any questions, please feel free to reach out. This letter will also be placed in the mail.

Thanks,

Adam Clark
Regional Manager
NRP (Operating) LLC
5260 Irwin Road
Huntington, WV 25705
304.522.5757
304.302.2368 {Direct}
304.522.5401 {Fax}

BRP LLC

5260 Irwin Road Huntington, West Virginia 25705 (304) 522-5757 · Fax (304) 522-5401

March 1, 2024

Community Planning
Comprehensive Plan Comments
P.O. Box 9810
Vancouver WA 98666

Attention: Bart Catching, Community Planning, 564.397.4909, bart.catching@clark.wa.gov

Jose Alvarez, Community Planning, 564.397.4898, jose.alvarez@clark.wa.gov

RE: 2025 Comprehensive Growth Management Plan Update, Clark County Community Planning

Mr. Cathcing and Mr. Alvarez,

BRP LLC is requesting that the properties present on the attached table be reviewed during the upcoming 2025 Comprehensive Growth Management Plan Update.

BRP LLC is a mineral owner, with reserved mineral and surface rights on over 1,500 acres in Clark County. The attached Parcel List provides the current Designation and Zoning, along with our requested change. This list took into consideration areas that do not have dwellings or critical infrastructure like roads and rail roads, even though BRP holds reserved mineral rights on the parcels.

If you have any questions, please contact me via email at: AClark@wpplp.com

Sincerely,

Adam Clark

Regional Manager

BRP LLC Parcle List			Clark County, WA			3/1/202	3/1/2024	
APN Number	BRP Mineral ID Surface Owner	Mineral Owner		Current Comp Plan Overlay	Current Zoning	Current Zoning Overlay.	BRP LLC Request	
25978300	0 5301100007 R H Emmerson & Son LLC	BRP LLC	FR-1	None	FR-80	None	Requesting Comprehensive Plan Overlay add Mining and Zoning Overlay add Suface Mine Overlay Designation.	
27265100	0 5301100006 Washington State	BRP LLC	FR-1	None	FR-80	None	Requesting Comprehensive Plan Overlay add Mining and Zoning Overlay add Suface Mine Overlay Designation.	
27244200	0 5301100004 Washington State	BRP LLC	FR-1	None	FR-80	None	Requesting Comprehensive Plan Overlay add Mining and Zoning Overlay add Suface Mine Overlay Designation.	
27244500	0 5301100004 Washington State	BRP LLC	FR-1	None	FR-80	None	Requesting Comprehensive Plan Overlay add Mining and Zoning Overlay add Suface Mine Overlay Designation.	
27435200	0 5301100014 Kravas Properties LLC	BRP LLC	RI	None	FR-80	None	Requesting Comprehensive Plan Overlay add Mining and Zoning Overlay add Suface Mine Overlay Designation.	
27434600	0 5301100020 Holten-Andersen	BRP LLC	FR-1	Mining	FR-80	Suface Mining	Requesting Comprehensive Plan Overlay add Mining and Zoning Overlay add Suface Mine Overlay Designation.	
28113400	0 5301100020 Holten-Andersen	BRP LLC	FR-1	Mining	FR-80	Suface Mining	Requesting Comprehensive Plan Overlay add Mining and Zoning Overlay add Suface Mine Overlay Designation.	
28342100	0 5301100020 Holten-Andersen	BRP LLC	FR-1	Mining	FR-80	Suface Mining	Requesting Comprehensive Plan Overlay add Mining and Zoning Overlay add Suface Mine Overlay Designation.	
28342200	0 5301100020 Holten-Andersen	BRP LLC	FR-1	Mining	FR-80	Suface Mining	Requesting Comprehensive Plan Overlay add Mining and Zoning Overlay add Suface Mine Overlay Designation.	
28342000	0 5301100020 Holten-Andersen	BRP LLC	FR-1	Mining	FR-80	Suface Mining	Requesting Comprehensive Plan Overlay add Mining and Zoning Overlay add Suface Mine Overlay Designation.	
27457400	0 5301100019 Warnke Jon	BRP LLC	FR-1	None	FR-80	None	Requesting Comprehensive Plan Overlay add Mining and Zoning Overlay add Suface Mine Overlay Designation.	
27479900	0 5301100022 Stephenson Paula Trustee	BRP LLC	FR-1	None	FR-80	None	Requesting Comprehensive Plan Overlay add Mining and Zoning Overlay add Suface Mine Overlay Designation.	
27479100	0 5301100021 Stephenson Dennis	BRP LLC	FR-1	None	FR-80	None	Requesting Comprehensive Plan Overlay add Mining and Zoning Overlay add Suface Mine Overlay Designation.	
27500800	0 5301100027 Stephenson Dennis	BRP LLC	FR-1	None	FR-80	None	Requesting Comprehensive Plan Overlay add Mining and Zoning Overlay add Suface Mine Overlay Designation.	
27661900	0 5301100028 Stephenson Dennis	BRP LLC	FR-1	None	FR-80	None	Requesting Comprehensive Plan Overlay add Mining and Zoning Overlay add Suface Mine Overlay Designation.	
23027600	0 5301100042 Rotchsy Brent	BRP LLC	FR-1	None	FR-80	None	Requesting Comprehensive Plan Overlay add Mining and Zoning Overlay add Suface Mine Overlay Designation.	
24784900	0 5301100049 Paladeni John Trustee	BRP LLC	FR-1	None	FR-80	None	Requesting Comprehensive Plan Overlay add Mining and Zoning Overlay add Suface Mine Overlay Designation.	
24786000	0 5301100049 Paladeni John Trustee	BRP LLC	FR-1	None	FR-80	None	Requesting Comprehensive Plan Overlay add Mining and Zoning Overlay add Suface Mine Overlay Designation.	
24785900	0 5301100050 Paladeni John Trustee	BRP LLC	FR-1	None	FR-80	None	Requesting Comprehensive Plan Overlay add Mining and Zoning Overlay add Suface Mine Overlay Designation.	
24785800	0 5301100050 Paladeni John Trustee	BRP LLC	FR-1	None	FR-80	None	Requesting Comprehensive Plan Overlay add Mining and Zoning Overlay add Suface Mine Overlay Designation.	

606.694.4674 (Cell)



CONFIDENTIALITY NOTICE:

The information in this email may be confidential or privileged. This email is intended to be reviewed by only the individual or organization named above. If you are not the intended recipient or an authorized representative of the intended recipient, you are hereby notified that any review, dissemination or copying of this email and its attachments, if any, or the information contained herein is prohibited. If you have received this email in error, please immediately notify the sender by return email and delete this email from your system.